(Revised 26 September 2014)

1. Trinomial Number (OFFICE USE ONLY): 46-HM-184F.S. 57	
2. Cemetery Name, Historic: _Capon Chapel	
5. UTM Zone:17 NAD:83 Easting:0720491 Northing:4349821	
NW Corner: E0720491 N4349851 NE Corner: E0720534 N4349837 SW Corner: E0720489 N4349809 SE Corner: E0720527 N4349806	
6. Location: is located approximately 2.5 miles east of the Community of Capon Bridge	
Ownership: Public: Municipal_x County State Federal	
Private: Family Churchx Denomination	
Fraternal Other	
8. Burial Population: _ca. 270	
9. Predominant Surnames: _Caudy, Pugh, Peacemaker_	
10. Mass Grave: Yes Nox Explain:	
11. Public Accessibility: Unrestrictedx_  Restricted  For permission to visit, contact	
12. Access into cemetery: By footx By car	
13. Terrain: Flat field	
14. Bounded by: Fencex Wall Hedge Other	
15. Condition: Well-maintainedx Poorly maintained Overgrown, easily identifiable Overgrown, unidentifiable Unidentifiable, but known to exist through tradition or other means (identify source)	
16. Disturbances:	
17. Cemetery Size and Orientation (please give dimensions in feet, and indicate compass direction for long and short axis): 170 feet N-S by 300 feet	

Cemetery Name: \_\_ Capon Chapel Cemetery

NR rating:\_NR

18. Historical Background (use continuation sheet if necessary):See report for this section_
19. Gravestones (Please list the number of gravestones that fit in the categories below. If this is guess or an approximation, put "circa" before the number. Include photographs and/or sketches of representative decorative carvings.):
Number of headstonesca.225+_ Number of burialsca. 270 Footstones?  Yesx No
Number of gravestones with burial dates from the 18 <sup>th</sup> century 19 <sup>th</sup> centuryx
20 <sup>th</sup> centuryx_ 21 <sup>th</sup> centuryx_
Please list the earliest headstone date1816 Most recent date2016
Number of gravestones of each material: Slate Marble Granitex Sandstonex Fieldstonex Limestonex other
Number of gravestones that are: Readablex_ Eroded_x_ Badly Tilted_x_ Cracked/Brokenx Broken but standingx_ Broken, no longer standing_x_ Location of stones no longer standing_within cemetery
Restoration efforts, if any:
20. Attachments: 1) a copy of the topographic quadrangle map indicating the cemetery's location, 2) general photograph(s) of the cemetery showing its setting and/or location, and 3) a list or copies of any reference information about the cemetery (books, personal communication, etc.).  21. Recorder:Jamie Vosvick Date:May 12, 2016 Telephone 304-242-3155Number: Address:Archaeological Consultants of the Midwest P.O. Box 6005 Wheeling, WV 26003

### Please return form to:

WV State Historic Preservation Office The Cultural Center 1900 Kanawha Boulevard, East Charleston, West Virginia 25305-0300

Trinomial Number: \_46-HM-184

## West Virginia Cemetery Inventory Form NR rating:\_NR

The cemetery is part of the Capon Chapel National Register of Historic Places property. The property entails the church, the cemetery, and the wrought iron fence.

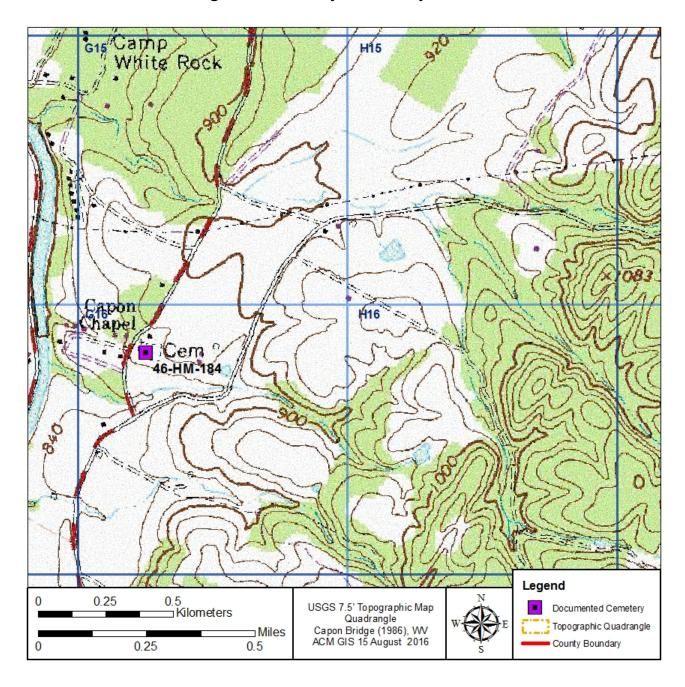
According to the NRHP nomination form, the chapel was constructed in circa 1852. The church is a front gable log structure with wood weatherboard siding and standing seam metal roof with snow birds.

The cemetery consists of the original section and a new section. The original section, which is a contributing resource to the NRHP property, is enclosed behind a wrought iron fence. There are approximately 270 burials in this section of the cemetery. The internments include free African-Americans and slaves. In addition to these burials, notable burials within the cemetery include Captain David Pugh and his family, as well as Captain Nixon. Captain Pugh was an elected county delegate to the Virginia secession convention of 1861 in Richmond; the captain voted to secede from the Union.

Captain Nixon was the founder of the Town of Marshall, West Virginia.

Circa 1990, the cemetery was expanded to the east. This new section, which is not part of the NRHP property, is enclosed behind a chain link fence.

It was ascertained that the church was eligible for listing on the NRHP under Criterion C as well as Criteria Consideration A. The church, with the old section of the cemetery and the wrought iron fence being contributing resources, was placed on the National Register in 2012.





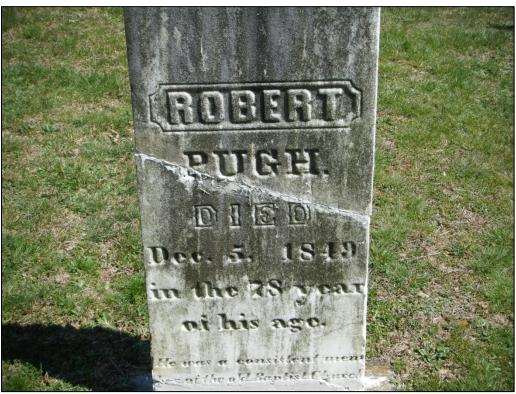
Photograph of 46-HM-184, looking southeast.



Photograph of 46-HM-184, looking east.




Photograph of 46-HM-184, looking west.



Photograph of a headstone documented at 46-HM-184.



Photograph of the earliest headstone documented at 46-HM-184.



Photograph of a 19<sup>th</sup> century hand inscribed headstone documented at 46-HM-184.

NR rating:\_NR



Photograph of a headstone documented at 46-HM-184.