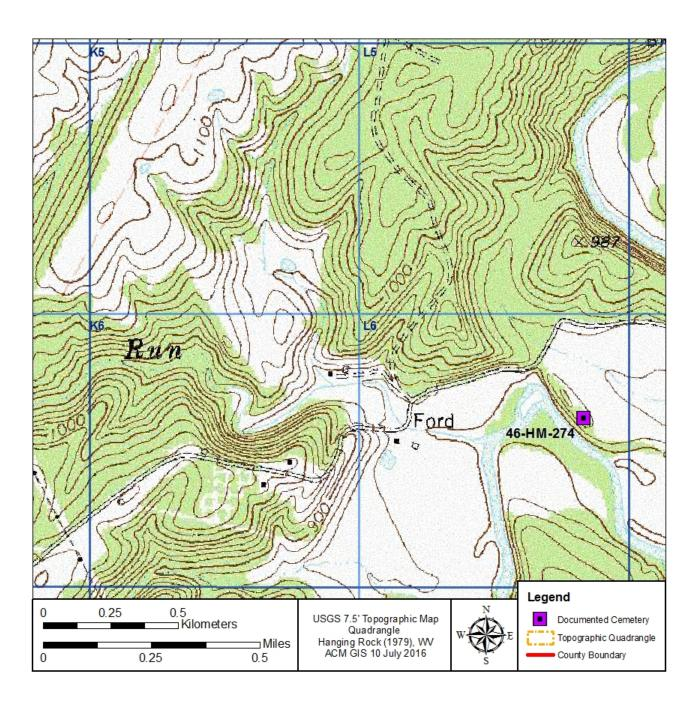

| West Virginia Cemetery Inventory Form NR rating: (Revised 26 September 2014) |
|---|
| 1. Trinomial Number (OFFICE USE ONLY): _46-HM-274F.S. 143 |
| 2. Cemetery Name, Historic: Mendenhall Cemetery Cemetery Name, Common: |
| 3. County: Hampshire 4. 7.5' Quadrangle Name: Hanging Rock |
| 5. UTM Zone:17 NAD:83 Easting:0713812Northing:4357166 |
| NW Corner:E0713801 N4357164NE Corner:E0713806 N4357172SW Corner:E0713812 N4357150SE Corner:E0713816 N4357154 |
| 6. Location: is located on a moderate slope in a wooded area along Gibbons Road near the Village of North River Mills |
| Public: Municipal County State Federal |
| Private: Familyx Church Denomination |
| Fraternal Other |
| 8. Burial Population:ca. 20 |
| 9. Predominant Surnames: _Williams |
| 10. Mass Grave: Yes NoX Explain: |
| 11. Public Accessibility: UnrestrictedX_ Restricted For permission to visit, contact |
| 12. Access into cemetery: By foot_x By car |
| 13. Terrain:Slope |
| 14. Bounded by: Fence Wall Hedge Othern/a |
| 15. Condition: Well-maintained Poorly maintained Overgrown, easily identifiable Overgrown, unidentifiable_x Unidentifiable, but known to exist through tradition or other means (identify source) |
| 16. Disturbances:Stones missing, numerous depressions noted with heavy periwinkle. Overgrown |
| 17. Cemetery Size and Orientation (please give dimensions in feet, and indicate compass direction |

for long and short axis): ______200 feet (N-S) by 60 feet _____


| West Virginia Cemetery Inventory Form NR rating: |
|---|
| Trinomial Number: _46-HM-274 Cemetery Name: |
| 18. Historical Background (use continuation sheet if necessary): |
| 19. Gravestones (Please list the number of gravestones that fit in the categories below. If this is guess or an approximation, put "circa" before the number. Include photographs and/or sketches of representative decorative carvings.): |
| Number of headstones_9Number of burialsca. 20Footstones? YesxNo |
| Number of gravestones with burial dates from the $18^{\text{th}} \text{ century}$ $19^{\text{th}} \text{ century} x$ $20^{\text{th}} \text{ century}$ $21^{\text{th}} \text{ century}$ |
| Please list the earliest headstone date1850 Most recent date? |
| Number of gravestones of each material: Slate Marble Granite Sandstonex_ Fieldstone Limestonex |
| Number of gravestones that are: Readable_1_ Erodedx_Badly Tilted Cracked/Broken Broken but standing_x_ Broken, no longer standing_x_ Location of stones no longer standing_Within cemetery |
| Restoration efforts, if any: |
| 20. Attachments: 1) a copy of the topographic quadrangle map indicating the cemetery's location, 2) general photograph(s) of the cemetery showing its setting and/or location, and 3) a list or copies of any reference information about the cemetery (books, personal communication, etc.). 21. Recorder:James Vosvick |
| Date:7/8/16 Telephone Number:304-242-3155 |
| Address:Archaeological Consultants of the Midwest _P.O. Box 6005 _Wheeling, WV 26003 |
| Please return form to: WV State Historic Preservation Office The Cultural Center 1900 Kanawha Boulevard, East Charleston, West Virginia 25305-0300 |



West Virginia Cemetery Inventory Form



Photograph of 46-HM-274, looking west.



Photograph of a tilted headstone and overgrowth documented at 46-HM-274.

West Virginia Cemetery Inventory Form

NR rating:



Photograph of a fieldstone marker encountered at 46-HM-274.



Photograph of a fallen and broken headstone documented at 46-HM-274.