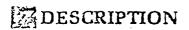


UNITED STATES DEPARTMENT OF THE INTERIOR NATIONAL PARK SERVICE

NATIONAL REGISTER OF HISTORIC PLACES INVENTORY -- NOMINATION FORM

FOR NPS USE ONLY			2.545.
RECEIVED			
	1	٠.	

114 4 7114 1 0 76 7	1\O1\11\12\12\10\1\1	CALT	INTERED	
SEEII	NSTRUCTIONS IN HOW T TYPE ALL ENTRIES 0	O COMPLETE NATIONA COMPLETE APPLICABLE	L REGISTER FORMS	5
MAME				
HISTORIC				. •
HISTORIC	15.	TOPPED DETIVE		
AND/OR COMMON	LOCUST CREEK CO	VERED BRIDGE	· · · · · · · · · · · · · · · · · · ·	
	<u> </u>	5	. The second	
DLOCATION				- :
STREET & NUMBER	· · · · · · · · · · · · · · · · · · ·			
Secondary R	oute 31, crossing Loc		NOT FOR PUBLICATION	
CITY, TOWN		*****	CONGRESSIONAL DISTR	ICT
STATE	<u>.x</u>	VICINITY OF Hillsboro	COUNTY	CODE
West Virginia		CODE 54	Pocahontas	075
[[]CLASSIFIC	ATION			
CATEGORY	OWNERSHIP	STATUS	PRES	ENTUSE
·DISTRICT	X_PUBLIC	X_occupied in service		MUSEUM
BUILDING(S)	PRIVATE	UNOCCUPIED	COMMERCIAL	PARK
XSTRUCTURE	BOTH	WORK IN PROGRESS	-EDUCATIONAL	-PRIVATE RESI
-SITE	PUBLIC ACQUISITION	ACCESSIBLE	ENTERTAINMENT	RELIGIOUS
OSJECT	IN PROCESS	YES: RESTRICTED	GOVERNMENT	SCIENTIFIC
	BEING CONSIDERED	X_YES: UNRESTRICTED	_INDUSTRIAL	X_TRANSPORTAT
		NO	MILITARY	OTHER:
OWNER OF	PROPERTY	The first first and a second of the second o	Particular Marie Village Inc. Control of the Contro	
NAME	West Virginia I	Department of Highway	vs	
STREET & NUMBER	nege varganas .		<i>y</i> –	
	1900 Washington	n Street, East		
CITY, TOWN			STATE	
Charleston		VICINITY OF	West Virgini	a 25305
园LOCATION	OF LEGAL DESCR	IPTION		
COURTHOUSE.		•		
REGISTRY OF DEEDS, S	TC. Unknown			
STREET & NUMBER		. 4		·
				· .
CITY, TOWN	•		STATE	
REPRESEN	TATION IN EXIST	ING SURVEYS		
TITLE				
		None		
DATE				
0.000.000.000		FEDERALST	ATE _COUNTY _LOCAL	
DEPOSITORY FOR SURVEY RÉCORDS				
CITY, TOWN			STATE	
		<u> </u>	******	



CONDITION

CHECK ONE

CHECK ONE

__EXCELLENT

__DETERIORATED

__UNALTERED

X.ORIGINAL SITE

X_ALTERED

__MOVED DATE

XGOOD _FAIR __RUINS

DESCRIBE THE PRESENT AND ORIGINAL (IF KNOWN) PHYSICAL APPEARANCE

The Locust Creek Covered Bridge is 113 feet-9 inches in length, and the center to center distance between the top chords is 13 feet-6 inches. It has board-and-batten siding and a standing seam metal roof.

Except for a few minor modifications, which include the center vertical, the small end panel-diagonals, and the discontinuity of the distinct "W" pattern at midspan, the truss is a double Warren system consisting of a series of two-5' x 7 inch double diagonals and 7 inch square single member counter diagonals, which fit between and are bolted to the double diagonals. The single diagonal ends extend through the top and bottom chords, both consisting of four-5 x 9 inch members, while the double diagonal ends butt into the single diagonals. Cross bracing at each panel functions as the only significant lateral bracing, since there are no transverse roof beams except at the ends of the bridge. The bridge is undergirded with three steel bents on the west side and two timber ones on the east side and does not appear to have any other major modifications.

ANIFICANCE

SPECIFIC DAT	es c 1870	BUILDER/ARC	HTECT Unknown	
##ISTOHIC 1400-1499 1500-1599 1600-1699 1700-1799 X1800-1899 1900-	ARCHEOLOGY-PREHISTORICARCHEOLOGY-HISTORICAGRICULTUREARCHITECTUREARTCOMMERCECOMMUNICATIONS	COMMUNITY PLANNING CONSERVATION ECONOMICS EDUCATION XENGINEERING EXPLORATION/SETTLEMENT JINDUSTRY JINVENTION	LANDSCAPE ARCHITECTURE LAW LITERATURE MILITARY MUSIC PHILOSOPHY POLITICS/GOVERNMENT	REUGIONSCIENCESCULPTURESOCIAL/HUMANITARIANTHEATER X_TRANSPORTATIONOTHER (SPECIFY)
_{jál} od .	, AF	IEAS OF SIGNIFICANCE CI	IECK AND JUSTIFY BELOW	

STATEMENT OF SIGNIFICANCE

Very little information is known about the history of the Locust Creek Covered Bridge. A search of the court records supplied no further information than that given in July, 1979 publication of The Pocahontas Times, of Marlinton, entitled "Pioneer Days." That information referred to George B. Cochran, who in 1879, was paid \$20.00 by the Pocahontas County Court for work done on the bridge. The article also mentioned that extensive repairs were made to the bridge in 1904, but no court records could be found to verify the making of repairs in 1904 or in the few years preceeding or following 1904. The date of construction of the bridge is thought to have been in the 1870s, following a petition which was made to the county court to locate a road at or near the Josiah Beard mill, which was located near the bridge.

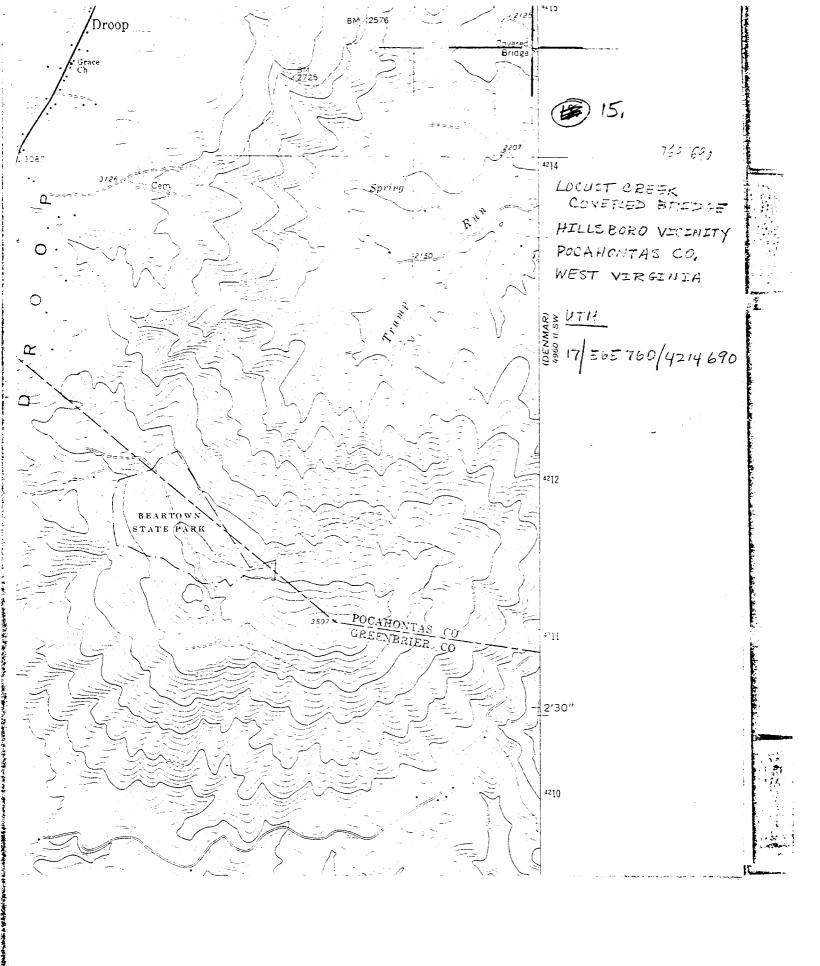
The Locust Creek Bridge is the only covered bridge reamining in Pocahontas County, and exhibits a truly unique example of a modified Warren truss system. The late noteable two span bridge at Renick, W. Va. used the same Warren framing system. Very few Warren trusses were used for covered bridges in North America. It is significant that there were at least two in West Virginia at one time.

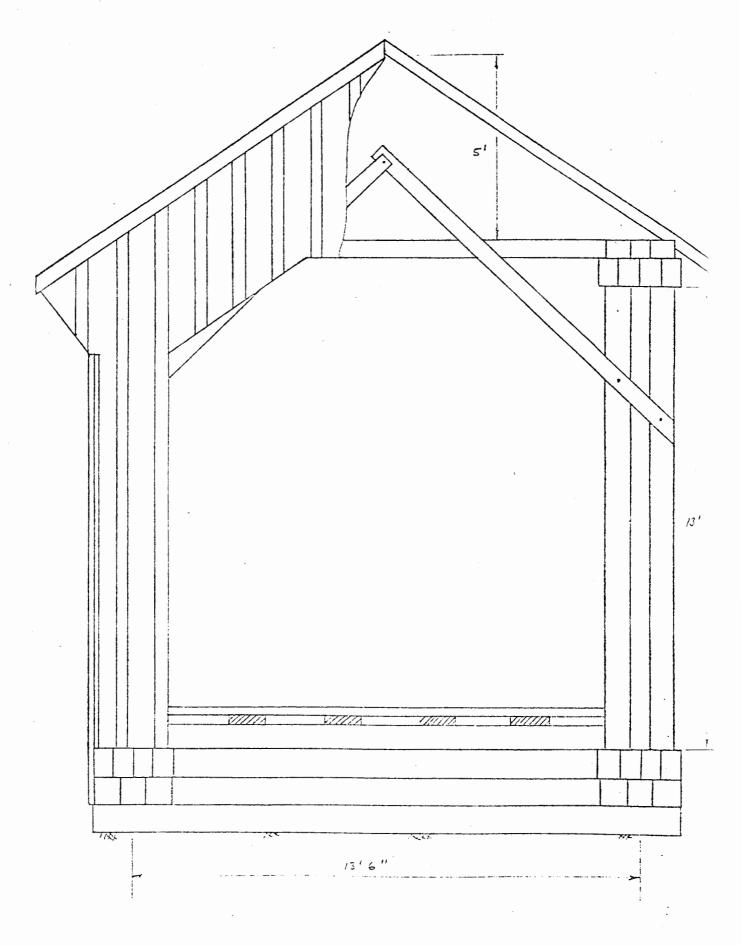
Ä

MAJOR BIBLIOGRAPHICAL REFERENCES

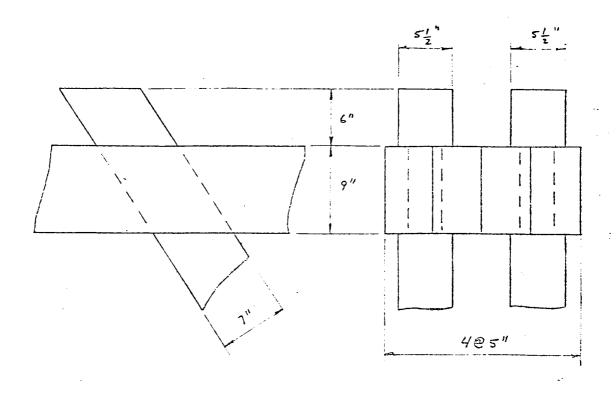
Bears, M. Katherine, "Locust Creek Covered Bridge," <u>Pocahontas Times</u>, 5 July 1979, p.5.

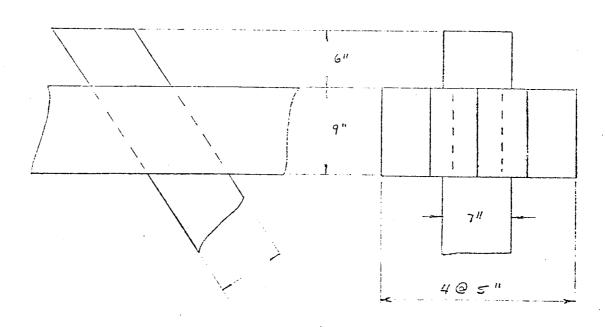
MGEOGRAPHICAL DATA	
ACREAGE OF NOMINATED PROPERTY Not Applicab	le_
QUADRANGLE NAME Droop	QUADRANGLE SCALE 1:24000
A[1,7] [5 6,5 7,6,0] [4,2]1,4 6,9,0] ZONE EASTING NORTHING	ZONE EASTING NORTHING
EL LL L	FLI LILL LILL
G L L L L L L L L L	H
VERBAL BOUNDARY DESCRIPTION	
LIST ALL STATES AND COUNTIES FOR PROPE	RTIES OVERLAPPING STATE OR COUNTY BOUNDARIES
STATE CODE	CODE
STATE CODE	COUNTY CODE
ORGANIZATION	ence & Technology and of Civil Engineering DATE
West Virginia University STREET & NUMBER	TELEPHONE
G14 Woodburn Hall, Town Campus	(304) 293-3867 STATE
Morgantown	West Virginia 26506
ESTATE HISTORIC PRESERVATION	
Page	OF THIS PROPERTY WITHIN THE STATE IS:
NATIONAL ST.	ATELOCAL
	National Historic Preservation Act of 1966 (Public Law 89-665). It Register and certify that it has been evaluated according to the ea.
STATE HISTORIC PRESERVATION OFFICER SIGNATURE	
TITLE	DATE
FOR NPS USE ONLY I HEREBY CERTIFY THAT THIS PROPERTY IS INCLUDE	O IN THE NATIONAL REGISTER
	DATE
KESPER OF THE NATIONAL REGISTER ATTEST:	DATE
CHIEF OF RECISTRATION	





18. LOCUST CREEK COVERED BRIDGE





18. LOCUST CREEK COVERED BRIDGE

